## **Drought Contingency Plan**


for

# San Jacinto River Authority GRP Division

Prepared by

**San Jacinto River Authority** 

Adopted: April 25, 2024



## Table of **Contents**

Section		Page
Section	1. Introduction	1-1
Section 2	2. Utility and Service Area Description	2-1
2.1	Utility Description	2-1
2.2	Service Area Description	2-1
Section ?	3. Drought Contingency Plan	3-1
3.1	Drought Contingency Plan – GRP Division	3-1
3.2	Trigger Conditions – Initiation and Termination	3-1
3.3	Notification of Initiation and Termination	3-4
3.4	Drought Response Stages	3-4
3.5	Pro Rata Water Allocation	3-6
3.6	Compliance Metrics	3-6
3.7	Public Involvement	3-7
3.8	Procedures for Granting Variances	3-7
3.9	Implementation and Enforcement	3-7
3.10	Coordination with Regional Water Planning Group	3-8
3.11	Updating of the Plan	3-8
<u>Tables</u> Table 2-	1. 2023 GRP Participant Water Production	2-3
Figure 2	-1. Watershed Area and Facility Locations	2-5

 $\frac{\textbf{Appendices}}{\textbf{Appendix} \ \textbf{A} - \textbf{Resolutions} \ \textbf{Passed by SJRA, Transmittal Letter to Region H RWPG}$ 

This page intentionally left blank.

#### **Section 1.** Introduction

In 1996, severe drought conditions affected every region of the State. Water systems throughout the State were forced to cope with water shortages or system capacity problems. In response to the 1996 drought, the 75<sup>th</sup> Texas Legislature enacted Senate Bill 1, which directed the State to take a regional approach to water planning. One of the provisions of the legislation required the Texas Commission on Environmental Quality (TCEQ) to adopt rules requiring wholesale and retail public water suppliers to develop water conservation and drought contingency plans.<sup>1</sup>

Water conservation and drought contingency plans work together to help Texans manage short-term and long-term water shortages. The goal of a water conservation plan is to achieve lasting, long-term improvements in water use efficiencies using strategies to reduce the amount of water withdrawn from a particular source, and to ensure that the water withdrawn is used in an efficient manner. Drought contingency plans are short-term in nature, using temporary supply and demand management measures in response to temporary and potentially recurring water shortages and other emergencies.

The San Jacinto River Authority (SJRA), as a water right holder and wholesale water supplier, is required to submit a Water Conservation and Drought Contingency Plan to the TCEQ and Texas Water Development Board (TWDB). SJRA was created by the Texas Legislature in 1937 to:

"Provide water for domestic, municipal, commercial, industrial and mining purposes within and without the watershed of [the San Jacinto River], including water supplies for cities, towns and industries, and in connection therewith to construct or otherwise acquire water transportation, treatment and distribution facilities and supplemental sources of water."<sup>2</sup>

The SJRA watershed includes all of Montgomery County and portions of Waller, Grimes, Walker, San Jacinto, Fort Bend, and Liberty Counties (Figure 1-1). The SJRA also serves customers and is authorized to operate in east Harris County through an agreement with the City of Houston.

SJRA is governed by a Board of Directors. The General Manager oversees approximately 170 employees and all facilities across five divisions: Lake Conroe, Highlands, Groundwater Reduction Plan (GRP), Woodlands, and Flood Management. The following is provided as the Drought Contingency Plan (including utility description, service area description, and drought measures) for the GRP Division (the Division). The Division's Water Conservation Plan is provided under separate cover.

\_

<sup>&</sup>lt;sup>1</sup> Senate Bill 1, 75th Legislature, Section 12.1272 of the Texas Water Code.

<sup>&</sup>lt;sup>2</sup> House Bill No. 832, 45th Legislature, Regular Session, Austin, TX, 1937.

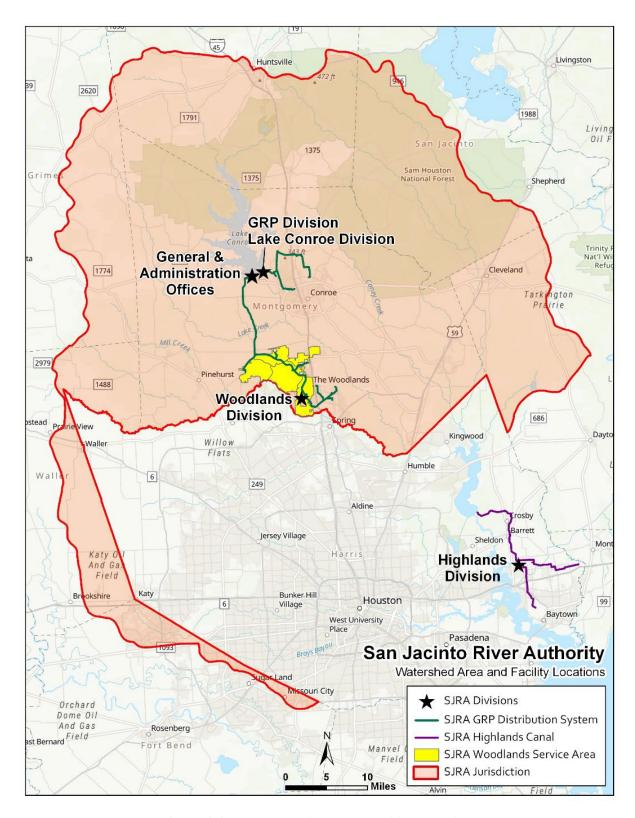


Figure 1-1. Watershed Area and Facility Locations

### Section 2. Utility and Service Area Description

#### 2.1 Utility Description

The Division's goal is to provide treated surface water to its GRP Participants in such a way that allows the GRP Participants to maintain compliance with the Lone Star Groundwater Conservation District (LSGCD) District Regulatory Plan (DRP) and provide supplemental potable water to Montgomery County. Through their research and permitting efforts, LSGCD determined that groundwater production in Montgomery County exceeded the sustainable recharge rate and in response established certain requirements to reduce groundwater use. Phase I of the LSGCD DRP, which was adopted in 2006, established a target for sustainable production. DRP Phase II(A) was adopted in 2008 and required entities or groups of entities permitted to produce 10 million gallons per year of groundwater (Large Volume Groundwater Users, or LVGUs) to assess future water needs and potential alternative supplies. Phase II(B) of the DRP required that all LVGUs either individually or in conjunction with others reduce their groundwater production to not more than 70% of their year 2009 permitted production (Total Qualifying Demand) no later than January 2016. In 2020, LSGCD adjusted their rules to remove the GRP designations as well as the requirement for groundwater withdrawal reduction.

The Division began to actively provide surface water on a wholesale basis in September 2015 in order to meet LSGCD requirements at the time. Although not all GRP Participants receive surface water from the Division, this Drought Conservation plan will be applied equally to all GRP Participants.

SJRA operates Lake Conroe, one of two major surface water supply reservoirs located in the San Jacinto River Basin. Completed in 1973, Lake Conroe is owned by SJRA and the City of Houston. SJRA owns one-third (33,333 ac-ft/yr) and the City of Houston owns two-thirds (66,667 ac-ft/yr) of the total 100,000 ac-ft/yr of permitted water rights from the lake under Certificate of Adjudication (COA) 10-4963. Lake Houston, which is owned by the City of Houston, is the other surface water supply reservoir in the basin.

SJRA's portion of the Lake Conroe water right plus a long-term water supply contract with the City of Houston for its water in Lake Conroe is used by the Division to meet the needs of its GRP Participants, as well as future needs. The SJRA's water right for Lake Conroe (33,333 ac-ft/yr) is permitted for multiple uses. The Division serves municipal customers by supplying wholesale surface water.

#### 2.2 Service Area Description

The approximately 2,453 square mile area of SJRA's jurisdiction within the San Jacinto River Basin is bounded on the north and the east by the Trinity River Basin and the Trinity-San Jacinto Coastal Basin, on the west by the Brazos River Basin, and on the south by Harris County. However, the

GRP Participants are located in Montgomery County (approximately 1,077 square miles). A map of the Division, showing the location of the Participants, is provided below (Figure 2-1).

Prior to the LSGCD conversion deadline of January 1, 2016, the Division began to supply select GRP Participants with water from Lake Conroe, with additional GRP Participants served with Lake Conroe supplies for subsequent conversion phases of implementation. Other GRP Participants will continue to utilize their current groundwater sources. Some GRP Participants may potentially also utilize other alternative water sources (Catahoula Formation groundwater, reuse, etc.) in conjunction with existing groundwater supplies or treated surface water. The Division does not own or operate wastewater infrastructure.

Prior to the surface water conversion, SJRA did not actively provide treated surface water to GRP Participants. Table 2-1 summarizes GRP Participant water use by source for 2023. It is estimated that total GRP Participant water demand was 72.32 MGD, of which 13.76 MGD was met by SJRA treated surface water.

The Division's service area is distributed across an extensive portion of Montgomery County, encompassing a large number of the communities south and east of Lake Conroe. The Division's infrastructure reaches GRP Participants through a phased development process, with the first phase of water distribution pipelines installed and operational prior to the LSGCD conversion deadline of January 1, 2016. The first phase provides treated Lake Conroe water supplies to the City of Conroe, The Woodlands, and several adjacent entities. A map of the Division's existing infrastructure is provided below (Figure 2-2). Additional GRP Participants may be served in future phases by expansion of the transmission system. As of 2023, the Division included 151 GRP Participants. The largest Participants are The Woodlands and the City of Conroe.

The Woodlands is a master-planned community located in southern Montgomery County, Texas on IH-45 just north of the Harris County line. The Woodlands is made up of eleven individual Municipal Utility Districts (MUDs) ("The Woodlands Districts"), ten of which are operated and managed through The Woodlands Water Agency (WWA), along with Harris-Montgomery County MUD No. 386 which is not part of the WWA. The WWA provides retail water and wastewater services to The Woodlands community. The Woodlands Districts purchase wholesale groundwater and wastewater treatment services from SJRA through the SJRA Woodlands Division. The Woodlands started receiving treated surface water from the GRP Division by the LSGCD conversion deadline of 2016 and The Woodlands MUDs have continued to be wholesale groundwater customers of the SJRA Woodlands Division.


The City of Conroe is the county Seat of Montgomery County and is located southeast of Lake Conroe near the intersection of IH-45 and Hwy 105. Conroe has grown rapidly in recent years, increasing in population from 36,811 in Year 2000 to 94,400 in 2022. Other GRP Participants include the cities of Cut

and Shoot, Magnolia, Oak Ridge North, Splendora, Willis, and Woodbranch, as well as numerous MUDs, water utilities, and communities.

Table 2-1. 2023 GRP Participant Water Production

Use Type	Treated Surface Water (MGD)	Groundwater (MGD)	Brackish Groundwater (MGD)	Reuse (MGD)	Total
Municipal	13.76	56.47	1.60	0.49	72.32
Industrial	0.00	0.00	0.00	0.00	0.00
Agricultural	0.00	0.00	0.00	0.00	0.00
Total	13.76	56.47	1.60	0.49	72.32

A full description of the Division's customer information can be found under separate cover in the Division's Water Conservation Plan.



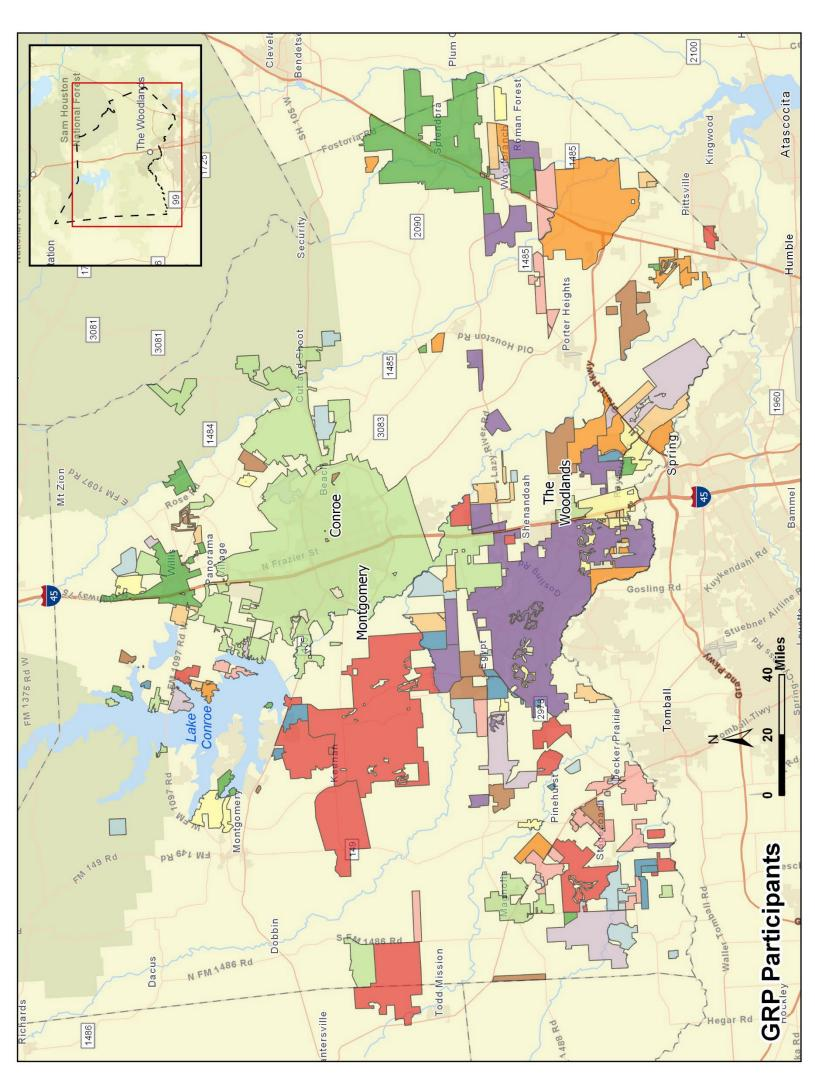


Figure 2-1. GRP Division Customers

This page intentionally left blank.

San Jacinto River Authority – GRP Division Drought Contingency Plan April 25, 2024

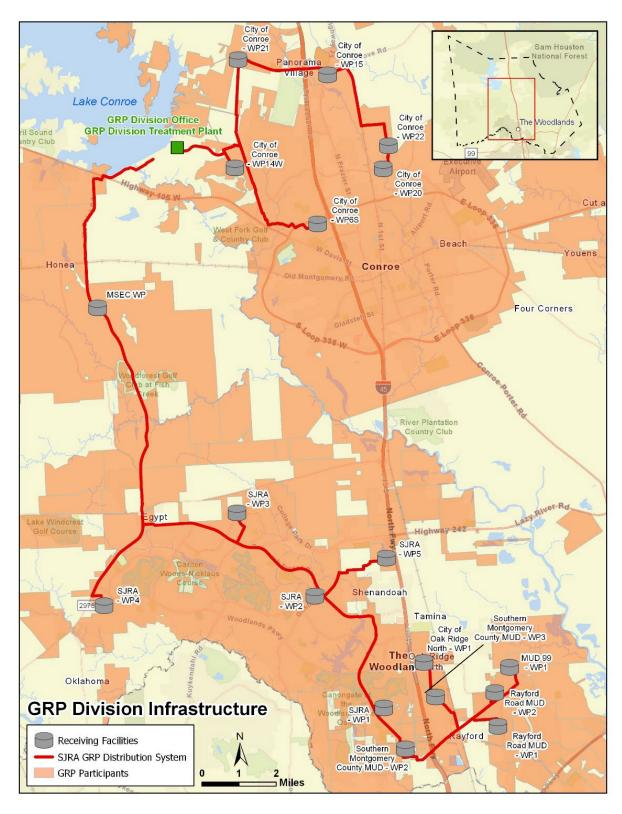


Figure 2-2. GRP Division Infrastructure

Utility and Service Area Description

This page intentionally left blank.

### Section 3. Drought Contingency Plan

Drought, or a number of other uncontrollable circumstances, can disrupt the normal availability of water supply. Even though an area may have an adequate water supply, the supply can become contaminated, or a disaster can disrupt or destroy the supply. During drought periods, consumer demand is often significantly higher than normal. The failure or inadequacy of the treated water delivery system can also present a utility with an emergency demand management situation.

It is important to distinguish between drought contingency planning and water conservation planning. As detailed in the Division's Water Conservation Plan, water conservation involves implementing permanent water use efficiencies or reuse practices. Drought contingency planning establishes temporary methods or techniques to be used only as drought and/or emergency conditions persist.

The SJRA has developed a drought contingency plan with regard to the wholesaling of treated surface water from Lake Conroe to the Participants of the GRP Division, as well as groundwater, reuse supplies, and any other supplies used by GRP Participants.

#### 3.1 Drought Contingency Plan – GRP Division

In order to conserve the available water supply and/or protect the integrity of water supply facilities during water supply shortages or other supply emergency conditions that can have adverse effects on its GRP Participants, SJRA has developed the following drought contingency plan elements.

#### 3.2 Trigger Conditions – Initiation and Termination

As discussed in Section 2 of this drought contingency plan, the Division uses SJRA's portion of the Lake Conroe water right plus a long-term water supply contract with the City of Houston for its water in Lake Conroe to meet the needs of its GRP Participants.

SJRA provides treated surface water from Lake Conroe to Participants of the GRP Division. For this plan, the drought stage of the SJRA Lake Conroe Division is the indicator of drought conditions in the Division and will be used as the basis for initiating and terminating drought stages.

The General Manager of the SJRA or a designated representative will monitor water supply and/or demand conditions on a monthly basis or more frequently as conditions warrant and will determine when conditions warrant initiation or termination of each drought stage. Because SJRA utilizes supplies from Lake Conroe, initiation of drought stages for the Division is based on the initiation of drought stages by the SJRA Lake Conroe Division, which is based on the water surface elevation of Lake Conroe. The trigger points utilized in the Lake Conroe Division Drought Contingency Plan and in turn by the GRP Division have been selected through a hydrologic modeling process to work conjunctively with the measures identified in

Section 3.4 below to extend the availability of critical water supplies while simultaneously achieving the highest practicable level of efficiency in water use from a social and economic standpoint across customer classes. If deemed appropriate by the General Manager or a designated representative, termination of a drought stage is followed by initiation of a lower drought stage. An Emergency Water Supply Condition may be initiated or terminated without subsequent enactment of other stages. The various drought contingency stages may be initiated or terminated at the discretion of the General Manager or a designated representative. Otherwise, initiation and termination of the stages shall be as follows:

#### **Stage 1: Voluntary Reduction**

#### Initiation:

- The SJRA Lake Conroe Division initiates Stage 1 of its Drought Contingency Plan; or
- Termination of a more severe drought condition, if deemed appropriate by the General Manager or a designated representative; or
- Equipment, pipeline, or sample failure deemed by the General Manager or a designated representative to necessitate enacting Stage 1; or
- Monitoring of water demands/weather forecasts indicates that earlier initiation is necessary, as determined by the General Manager or designated representative.

#### **Termination:**

- The SJRA Lake Conroe Division terminates Stage 1 of its Drought Contingency Plan; or
- Resolution of equipment, pipeline, or sample failure conditions; or
- Termination of Stage 1 due to indications from monitoring of water demands/weather forecasts.

#### **Stage 2: Moderate Conditions**

#### Initiation:

- The SJRA Lake Conroe Division initiates Stage 2 of its Drought Contingency Plan; or
- Termination of a more severe drought condition, if deemed appropriate by the General Manager or a designated representative; or
- Equipment, pipeline, or sample failure deemed by the General Manager or a designated representative to necessitate enacting Stage 2; or
- Monitoring of water demands/weather forecasts indicates earlier initiation is necessary, as
  determined by the General Manager or designated representative.

#### Termination:

- The SJRA Lake Conroe Division terminates Stage 2 of its Drought Contingency Plan; or
- Resolution of equipment, pipeline, or sample failure conditions; or
- Termination of Stage 2 due to indications from monitoring of water demands/weather forecasts.

#### **Stage 3: Advanced Conditions**

#### Initiation:

- The SJRA Lake Conroe Division initiates Stage 3 of its Drought Contingency Plan; or
- Termination of a more severe drought condition, if deemed appropriate by the General Manager or a designated representative; or
- Equipment, pipeline, or sample failure deemed by the General Manager or a designated representative to necessitate enacting Stage 3; or
- Monitoring of water demands/weather forecasts indicates earlier initiation is necessary, as
  determined by the General Manager or designated representative.

#### Termination:

- The SJRA Lake Conroe Division terminates Stage 3 of its Drought Contingency Plan; or
- Resolution of equipment, pipeline, or sample failure conditions; or
- Termination of Stage 3 due to indications from monitoring of water demands/weather forecasts.

#### **Stage 4: Severe Conditions**

#### Initiation:

- The SJRA Lake Conroe Division initiates Stage 4 of its Drought Contingency Plan; or
- Equipment, pipeline, or sample failure deemed by the General Manager or a designated representative to necessitate enacting Stage 4; or
- Monitoring of water demands/weather forecasts indicates earlier initiation is necessary, as
  determined by the General Manager or designated representative.

#### **Termination:**

- The SJRA Lake Conroe Division terminates Stage 4 of its Drought Contingency Plan; or
- Resolution of equipment, pipeline, or sample failure conditions; or
- Termination of Stage 4 due to indications from monitoring of water demands/weather forecasts.

#### **Emergency Water Supply Condition**

#### Initiation:

- The SJRA Lake Conroe Division initiates an Emergency Water Supply Condition under its Drought Contingency Plan; or
- Anticipation of a drought condition beyond historical level of severity; or
- System failure in the GRP Division system; or
- Contamination of the water supply has occurred; or
- Equipment, pipeline, or sample failure deemed by the General Manager or a designated representative to necessitate enacting an Emergency Water Supply Condition; or
- Enactment of Emergency Water Supply Condition initiation due to other factors at the discretion of the General Manager or a designated representative.

#### Termination:

- The SJRA Lake Conroe Division terminates an Emergency Water Supply Condition under its Drought Contingency Plan; or
- Restoration of the GRP Division system to operational status; or
- Containment or elimination of water supply contamination; or
- Resolution of equipment, pipeline, or sample failure conditions; or
- Termination of Emergency Water Supply Condition due to other factors at the discretion of the General Manager or a designated representative.

Each stage may also be initiated or terminated at the discretion of the General Manager or a designated representative.

#### 3.3 Notification of Initiation and Termination

The General Manager of the SJRA or a designated representative will notify the GRP Participants in writing by electronic mail when a trigger condition has been met. When the trigger conditions that initiated the drought measures have subsided, the General Manager or a designated representative will inform the GRP Participants in writing by electronic mail. Additionally, TCEQ will be notified per their regulations of initiation or termination of drought stages beyond Stage 1. Notification of drought stage initiation or termination will also be posted on the SJRA website.

#### 3.4 Drought Response Stages

The General Manager or a designated representative will monitor water supply and/or demand

conditions, and in accordance with the triggering criteria set forth in Section 3.2 will determine that a water shortage exists, or when an emergency condition exists. The reductions listed below have been selected through a hydrologic modeling process to work conjunctively with the trigger points identified in Section 3.2 above to extend the availability of critical water supplies while simultaneously achieving the highest practicable level of efficiency in water use from a social and economic standpoint across customer classes. The following actions will be taken when a drought stage or Emergency Water Supply Condition is initiated:

#### **Stage 1: Voluntary Reduction**

#### Target: Achieve a voluntary 5% reduction in use

- Contact GRP Participants to discuss situation.
- Request that GRP Participants initiate voluntary measures to reduce water use.

#### **Stage 2: Moderate Conditions**

#### Target: Achieve a 5% reduction in use (October through March)

#### Achieve a 10% reduction in use (April through September)

- Contact GRP Participants to discuss situation.
- Require GRP Participants to initiate mandatory measures to reduce water use by a seasonal 5% or 10%.

#### **Stage 3: Advanced Conditions**

#### Target: Achieve a 10% reduction in use (October through March)

#### Achieve a 20% reduction in use (April through September)

- Contact GRP Participants to discuss situation and continue to do so on a weekly basis until termination.
- Require GRP Participants to initiate mandatory measures to reduce water use by a seasonal 10% or 20%.

#### **Stage 4: Severe Conditions**

#### Target: Achieve a 15% reduction in use (October through March)

#### Achieve a 30% reduction in use (April through September)

 Contact GRP Participants to discuss situation and continue to do so on a weekly basis until termination.  Require GRP Participants to initiate mandatory measures to reduce water use by a seasonal 15% or 30%.

#### **Emergency Water Supply Condition**

#### Target: Subject to scope and nature of emergency

- If appropriate, notify city, county, and/or state emergency response officials for assistance.
- Assess the severity of the problem and identify actions needed and time required to solve the problem.
- Notify TCEQ within five days of initiation or termination of emergency conditions.
- Inform GRP Participants and discuss possible actions, including but not limited to initiation of actions available under Stages 1 through 4.
- If deemed necessary by the General Manager or a designated representative, impose
  mandatory water rationing per Texas Water Code (TWC) §11.039 to reduce water demand
  to a level determined by the General Manager or a designated representative and notify
  TCEQ.
- Undertake necessary actions, such as repair or cleanup, to resolve issue.

#### 3.5 Pro Rata Water Allocation

If deemed necessary by the General Manager or a designated representative due to a drought or Emergency Water Supply Condition, SJRA will initiate allocation of water supplies on a pro rata basis in accordance with TWC §11.039 and the force majeure clause and other relevant terms of the contract in place with each GRP Participant. TWC §11.039 directs that if a shortage occurs due to drought, accident, or other cause in a water supply covered by a TWDB-approved Water Conservation Plan, the entity controlling the supply shall divide the water to be distributed pro rata among all customers.

#### 3.6 Compliance Metrics

The target of Stages 1 through 4 (and in some circumstances an Emergency Water Supply Condition) is to reduce water use by certain percentages. Because water demands for GRP Participants change over time and may be impacted by weather conditions or application of drought response measures, a standard approach to defining a Participant's demand must be applied. For the purposes of this drought contingency plan, each Participant's demand shall be determined as that Participant's water use for the preceding two SJRA fiscal years, averaged for each month. Participant requests for variances to the provided demand values will be considered at an administrative level through an appeal process as described in Section 3.8.

#### 3.7 Public Involvement

Public involvement measures associated with this drought contingency plan shall include the following:

- Making proposed documents available to the public prior to adoption, upon request.
- Posting of notice of an SJRA Board of Directors meeting to include consideration of the plan for adoption.
- Consideration and adoption of the plan by the SJRA Board of Directors at a meeting to be open to the public.
- Upon adoption of the plan, the completed drought contingency plan with relevant documentation reflecting adoption will be posted on the SJRA website.

#### 3.8 Procedures for Granting Variances

The General Manager or a designated representative may grant a temporary variance to mandatory measures to reduce water use, to calculated GRP Participant demand as discussed in Section 3.6, or to pro rata water allocation policies if one or more of the following conditions are met:

- Failure to grant such variance would cause an emergency condition adversely affecting the public health, welfare, or safety.
- Compliance with this plan cannot be technically accomplished during the duration of the water supply shortage or other conditions for which the plan is in effect.
- Alternative methods can be implemented which will achieve the same level of reduction in water use.

The decision to grant or deny such a variance is at the discretion of the General Manager or a designated representative. Persons or entities requesting an exemption from the provisions of this plan shall file a written petition for variance with the General Manager or a designated representative within five business days after the mandatory measures to reduce water use or the pro rata allocation has been invoked. Once received, the General Manager or a designated representative will have five business days to respond, in writing, to a petition for variance.

#### 3.9 Implementation and Enforcement

The General Manager or a designated representative will be responsible for implementation and enforcement of the drought contingency plan. During any period when pro rata allocation of available water supplies is in effect, the General Manager or a designated representative has the authority to discontinue service to any GRP Participant who fails to comply with the conditions of the allocation, declaring the customer in breach of contract. Prior to discontinuance of service, the General Manager or a designated

representative will issue a warning to the GRP customer, and work with the Participant to ensure that they are complying with the restrictions. In the event the GRP customer fails to voluntarily comply, a court injunction will be obtained for violation of the Texas Water Code and for breach of contract.

Once notified of initiation of a drought stage with mandatory demand reduction, GRP Participants are required to reduce their water use in accordance with the appropriate stage as described above. In order to promote compliance with the drought contingency plan, the General Manager or a designated representative may enact a special temporary drought contingency rate structure with certain non-promotional rates for each drought stage. GRP Participants failing to comply with mandatory demand reductions may also be subject to disincentive fees and be required to reimburse SJRA for any costs, fines, or penalties incurred by SJRA as a result of the Participant's noncompliance. Enforcement actions, including penalties, will not be put into place until 30 calendar days after a drought stage is initiated.

#### 3.10 Coordination with Regional Water Planning Group


The GRP Division is located within the Region H Regional Water Planning Area. In accordance with TCEQ rules, SJRA has provided a copy of the GRP Division drought contingency plan to the Region H Regional Water Planning Group. A copy of the transmittal letter is included in Appendix A.

#### 3.11 Updating of the Plan

Every five years, SJRA will examine the Division operations to determine if trigger conditions need to be re-established. Updates may also be considered earlier than each five years in the case of any changes to operations that would warrant a re-examination of the trigger conditions. Any updates will result in a revised drought contingency plan.

The drought contingency plan for the Division has been adopted by a resolution of the Board of Directors of SJRA. A copy of the resolution is included in Appendix A.

Appendix A
Resolutions Passed by SJRA
Transmittal Letter to Region H RWPG



## RESOLUTION NO. <u>2024-R-13</u>

RESOLUTION ADOPTING REVISED WATER CONSERVATION PLANS AND DROUGHT CONTINGENCY PLANS; AUTHORIZING THE IMPLEMENTATION OF SUCH REVISED PLANS; REPEALING AND RESCINDING ALL PRIOR PLANS; AND CONTAINING OTHER PROVISIONS RELATING TO THE SUBJECT

WHEREAS, the San Jacinto River Authority (the "Authority") has water rights issued by the Texas Commission on Environmental Quality and its predecessor agencies (collectively, the "TCEQ") to divert water from the San Jacinto River and Trinity River basins; and

WHEREAS, the Authority, by and through its Highlands Division, owns and operates water supply and distribution systems and facilities, including the Lake Houston Pump Station, East Canal Transfer Pump Station, South Canal Transfer Pump Station, Highlands Reservoir, and the Highlands Canal System, in order to sell and deliver water out of such rights to certain customers generally located in eastern Harris County; and

WHEREAS, the Authority also owns an interest in Lake Conroe Dam and Reservoir, located in Montgomery and Walker Counties ("Lake Conroe") upstream on the San Jacinto River from the Lake Houston Reservoir, and holds certain contract rights and water rights issued by the TCEQ to divert or release and use water from Lake Conroe; and

WHEREAS, the Authority, by and through its Lake Conroe Division, operates Lake Conroe and sells water out of such rights to customers located in Montgomery County, and

WHEREAS, the Authority, by and through its Woodlands Division, owns and operates an extensive water supply and distribution system and facilities for providing regional, wholesale services to customers in the area of The Woodlands; and

WHEREAS, the Authority, by and through its Groundwater Reduction Plan Division (the "GRP Division"), owns and operates a surface water treatment facility and transmission system that withdraws water from Lake Conroe for treatment, distribution and sale to its Woodlands Division and certain other customers; and

WHEREAS, in connection with the management of such facilities, systems and operations, the Authority has previously adopted various Water Conservation Plans and Drought Contingency Plans (collectively, the "Plans") in accordance with the requirements of Chapter 11, Texas Water Code, as amended, and the rules of the TCEQ under Chapter 288 of Title 30, Texas Administrative Code, as amended; and

WHEREAS, the Board of Directors of the Authority has determined that it is in the public interest to revise and replace the Plans; Now, Therefore,

BE IT RESOLVED BY THE BOARD OF DIRECTORS OF THE SAN JACINTO RIVER AUTHORITY, THAT:

511772.1 - 1 -

- Section 1: The Plans, as previously adopted and amended by the Authority, are hereby repealed and rescinded in their entirety.
- Section 2: The Board of Directors of the Authority hereby approves and adopts the revised water conservation and drought contingency plans, each dated as of the date hereof, titled as follows: Water Conservation Plan for San Jacinto River Authority Highlands Division; Drought Contingency Plan for San Jacinto River Authority Highlands Division; Water Conservation Plan for San Jacinto River Authority Lake Conroe Division; Drought Contingency Plan for San Jacinto River Authority Water Conservation Plan for San Jacinto River Authority Woodlands Division; Drought Contingency Plan for San Jacinto River Authority GRP Division; and Drought Contingency Plan for San Jacinto River Authority GRP Division; the "Revised Plans").
- Section 3: The Revised Plans, together with any amendments thereto which may be made from time to time, shall be maintained on file in the official records of the Authority and filed, as appropriate, with the TCEQ, the Texas Water Development Board and any other agencies with jurisdiction.
- <u>Section 4</u>: It shall be the policy of the Authority that the programs and procedures set forth in the Revised Plans be implemented immediately.
- <u>Section 5</u>: The General Manager of the Authority is hereby designated as the official responsible for implementation of the Revised Plans in accordance with the guidelines set forth in the Revised Plans.
- Section 6: It shall be the policy of the Authority to support and assist its wholesale and retail customers in (1) designating their pre-assigned officials as having the responsibility and authority to implement the Revised Plans, (2) allowing for enforcement of the Revised Plans, and (3) providing civil penalties for noncompliance with the Revised Plans.
- Section 7: It shall be the policy of the Authority that the Water Conservation Plan for San Jacinto River Authority GRP Division and the Drought Contingency Plan for San Jacinto River Authority GRP Division establish minimum requirements which shall be adopted, respectively, in a water conservation plan and a drought contingency by each participant in the Authority's Groundwater Reduction Plan. The General Manager of the Authority and the GRP Administrator are hereby authorized and directed to take such actions as are deemed necessary and appropriate to ensure that the participants in the Authority's Groundwater Reduction Plan (the "Participants") adopt water conservation plans and drought contingency plans that are reasonably determined to meet or exceed such minimum requirements. Further, it shall be the policy of the Authority to support and assist the Participants in (1) adopting such water conservation plans and drought contingency plans, and (2) implementing and enforcing such water conservation plans and drought contingency plans.

511772.1 - 2 -

Section 8: This Resolution shall be and remain in full force and effect from and after the date of its passage and approval.


PASSED AND APPROVED this 25th day of April, 2024.

President, Board of Directors

Secretary, Board of Directors

(SEAL)

511772.1 - 3 -





April 25, 2024

Mark Evans, Chair Region H Water Planning Group c/o San Jacinto River Authority P.O. Box 329 Conroe, Texas 77305

Re: Water Conservation and Drought Contingency Plans

Dear Mr. Evans:

Please find enclosed one (1) copy of the revised Water Conservation and Drought Contingency Plans for the San Jacinto River Authority's Lake Conroe, GRP, Woodlands, and Highlands Divisions. San Jacinto River Authority's Board of Directors adopted the enclosed plans on April 25, 2024. These revisions have been completed to meet the regulatory requirement to update and submit the Plans to TCEQ and TWDB by May 1, 2024. Electronic versions of the Plans are available on San Jacinto River Authority's website at <a href="http://www.sjra.net/about/wc-dcp/">http://www.sjra.net/about/wc-dcp/</a>.

If you have any questions, please do not hesitate to contact me at (936) 588-3111 or mbarrett@sjra.net.

Sincerely,

Matt Barrett, P.E.

Matt

Water Resources and Flood Management Division Manager

San Jacinto River Authority

Cc: Aubrey A. Spear, P.E.

Ed Shackelford, P.E.

Chris Meeks Richard Tramm

**Bret Raley** 

(F) 936.588.3043

(F) 281.426.2877

